STREET ADDRESS: 620 Prospect Ave. (formerly 620 75 St.) HISTORIC NAME: Robert L. Updike House

MAP & PARCEL: 25-2

DATE / PERIOD: 1904

CENSUS TRACT AND BLOCK: 5-112

STYLE

PRESENT ZONING: R-2

Colonial Revival HEIGHT (to cornice) OR STORIES: 2 Storeys

ORIGINAL OWNER: Robert L. Updike

DIMENSIONS AND LAND AREA: .43 acre

ORIGINAL USE:

Residence

CONDITION : Good SURVEYOR:

PRESENT USE :

Rental Property (Residence)

Bibb

PRESENT OWNER: William Ivar Mawyer ADDRESS: Box 67

DATE OF SURVEY: Spring 1980

City Records

North Gardens, Virginia

SOURCES:

William Ivar Mawyer

Fendol Carter

ARCHITECTURAL DESCRIPTION

When seen at a disctance, this large house has the appearance of a much older house that has had a Colonial Revival portico added to it at a later date. The house is two storeys tall, three bays wide, and double pile with a full height portico on the facade and a wide 1-storey back porch. It is set on a low brick foundation without a basement. Six projecting courses of half-thickness brick form the water table. Above it, brick is laid in 6-course American bond. The steep gable roof is covered with standing-seam metal and has projecting eaves and verges, boxed cornice with returns, and a plain frieze. There are four interior chimneys; all are capped and two also have stringcourses. Windows are double sash, 1-over-1 light, with wooden sills, architrave trim, and heavy concrete lintels. They are shorter at the second level and still shorter and smaller at the attic level. There is a cornerstone with the date 1904 under the western window on the facade and a plain inset panel under the other window. A full height portico covers the central bay of the facade. Four square brick columns with corbelled capitals, all painted white, support a wooden-shingled pediment. The ground level floor is made of octagonal concrete blocks. There is a 2-light rectangular transom above the wide double entrance doors. Above the entrance there is a small hanging balcony. Its balustrade is a wrought iron fence with richly decorated posts. Access is through a round-arched door with concrete keystone and endblocks and a half-round transom. The 1-storey back porch originally overlooked the Updike Brickyard. It has a low-pitched hip roof covered with standing-seam metal, with boxed cornice and plain frieze, supported by four slender Tuscan columns. It has a concrete floor.

HISTORICAL DESCRIPTION

In 1899 Robert L., Walter G., and E. Byrd Updike purchased 6 3/4 acres comprising a large part of the proposed Olinda subdivision on the old Orangedale estate (DB 114-166). All three were associated with their brother in the Eston Updike Brickyard just north of this tract. Robert L. Updike bought his brothers' shares of the property and built this house in 1904, according to tax records. Updike died in 1937 (City WB 4-329), and the house was sold in 1940 to George M. Marshall, Lula Mae Marshall and Nellie Lewis Patterson (City DB 103-163). Mrs. Patterson bought the others' shares in 1957 (DB 199-117). Fendol P. Carter bought the house in 1960 (DB 217-366) and sold it to the present owner in 1978 (DB 396-820). He has subdivided the S4-acre lot. This house has been used as rental property for 40 years, but has been maintained in good condition. Additional References: City DB 370-289. for 40 years, but has been maintained in good condition. Additional References: City DB 370-289.

SIGNIFICANCE

This house is an interesting vernacular interpretation of the Colonical Revival style.

ROBERT L. UPDIKE HOUSE



STREET ADDRESS:
MAP & PARCEL:
VDHR FILE NUMBER:
CITY FILE NUMBER:
PRESENT ZONING:
ORIGINAL OWNER:
ORIGINAL USE:
PRESENT USE:
PRESENT OWNER:
ADDRESS:

HISTORIC NAME:
DATE/PERIOD:
STYLE:
HEIGHT IN STORIES:
DIMENSIONS AND LAND AREA:
CONDITION:
SURVEYOR:
DATE OF SURVEY:
SOURCES:

620 Prospect Avenue (formerly 620 7 1/2 Street)
25-2
104-235
341
R-3
Robert L. Updike
Residence
Rental Property (Residence)
Keith O. Woodard
304 14th Street NW
Charlottesville, VA 22903

Robert L. Updike House 1904 Colonial Revival 2 storeys .43 acre Good Bibb Spring 1980 City Records William Ivar Mawyer Fendol Carter

ROBERT L. UPDIKE HOUSE

ARCHITECTURAL DESCRIPTION

When seen at a distance, this large house has the appearance of a much older house that has had a Colonial Revival portico added to it at a later date. The house is two storeys tall, three bays wide, and double pile with a full height portico on the facade and a wide 1-storey back porch. It is set on a low brick foundation without a basement. Six projecting courses of half-thickness brick form the watertable. Above it, brick is laid in 6-course American bond. The steep gable roof is covered with standing-seam metal and has projecting eaves and verges, boxed cornice with returns, and a plain gable frieze. There are four interior chimneys; all are capped and two also have string courses. Windows are double sash, 1-over-1 light, with wooden sills, architrave trim, and heavy concrete lintels. They are shorter at the second level and still shorter and smaller at the attic level. There is a cornerstone with the date 1904 under the western window on the facade and a plain inset panel under the other window. A full height portico covers the central bay of the facade. Four square brick columns with corbelled capitals, all painted white, support a wooden-shingled pediment. The foundation is made of octagonal concrete blocks. There is a 2-light rectangular transom above the wide double entrance doors. Access is through a round-arched door with concrete keystone and endblocks and a half-round transom. The 1-storey back porch originally overlooked the Updike Brickyard. It has a low-pitched hip roof covered with standing-seam metal, with boxed cornice and plain frieze, supported by four

HISTORICAL DESCRIPTION

In 1899 Robert L., Walter G., and E. Byrd Updike purchased 6 3/4 acres comprising a large part of the proposed Olinda subdivision on the old Orangedale estate (DB 14-166). All three were associated with their brother in the Eston Updike Brickyard just north of this tract. Robert L. Updike bought his brothers' share of the property and built this house in 1904, according to tax records. Updike died in 1937 (City WB 4-329), and the house was sold in 1940 to George M. Marshall, Lula Mae Marshall and Nellie Lewis Patterson (City DB 103-163). Mrs. Patterson bought the others' shares in 1957 (DB 199-117). Fendol P. Carter bought the house in 1960 (DB 217-366) and sold it to the William Ivar Mawyer in 1978 (DB 396-820), who subdivided the 5 1/2-acre lot.

Keith O. Woodard purchased the property in 1987 (DB 498-777). This house has been used as a rental property for 40 years, but has been maintained in good condition. Additional Referenceses: City DB 370-289.

STATEMENT OF SIGNIFICANCE

The Robert L. Updike House is an interesting vernacular interpretation of the Colonial Revival style. It is listed individually on the National Register of Historic Places as a member of the Charlotteville Multiple Resource Area.

The House, built in 1904, is unusual for its style in that it was most likely designed by its builder-owner, and is probably the largest "vernacular" Colonial Revival house in Charlottesville. Of special interest are the unique brick columns, obviously built of that material because the owner was the proprietor of a brickyard adjacent to this property.

VDHR Reconnaissance Survey Form

VIRGINIA DEPARTMENT OF HISTORIC RESOURCES PROPERTY SURVEY FORM RECONNAISSANCE LEVEL

IDENTIFICATION INFORMATION

VDHR File # 104-0235-000

Property Name:

Historic

Robert L. Updike House

NR Property Category: Building

Wuzit: House

Tax Code: Section Parcel

25 2

County/City: Charlottesville (City)

USGS Map:

USGS Quad: Charlottesville East

ADDRESS/LOCATION INFORMATION

Address: 620

Prospect Avenue

Street

Location:

Vicinity of: Municipality:

ZIP: 22903

PROPERTY CLASSIFICATION INFORMATION

Property Boundaries: Ownership: Private

RESOURCE COUNT -

Category Contributing?

1 Building

Contributing

TOTAL: 1

Contrib:

Non-Contrib:

WUZIT COUNT -

Wuzit Contributing?

1 House

Contributing

TOTAL: 1

Contrib:

Non-Contrib:

RESOURCE - GENERAL DESCRIPTIVE INFORMATION

Resource Level:

Estimated Construction Date: 1904

Source of Date: Tax Records Physical Status: Existing

Condition: Good Threat: None Known

Degree of Historic Integrity:

Association:

Design: Feeling: Location: Materials: Setting: Workmanship:

PRIMARY RESOURCE RECONNAISSANCE DESCRIPTION

Architectural Style/Derivative: Colonial Revival

of Stories: 2.0 # of Bays Wide: 3 # of Bays Deep: 2 Arch Config: Geo Config:

Footprint:

Windows

sash

Component # Form/Treatment Material Matr'l Treatment Interior End Chimneys Brick Corbelled Foundation Brick Portico Full-ht.w/pediment Brick Roof Gable Metal Standing seam

Wood 1/1 Double-hung

Brief Architectural Description of Primary Resource: When seen at a distance, this large house has the appearance of a much older house that has had a Colonial Revival portico added to it at a later date. The house is two storeys tall, three bays wide, and double pile with a full height portico on the facade and a wide 1-storey back porch. It is set on a low brick foundation without a basement. Six projecting courses of half-thickness brick form the water table. Above it, brick is laid in 6-course American bond. The steep gable roof is covered with standing-seam metal and has projecting eaves and verges, boxed cornice with returns, and a double sash, 1-over-1 light, with wooden sills, architrave trim, and heavy concrete lintels. are shorter at the second level and still shorter and smaller at the attic level. There is a cornerstone with the date 1904 under the western window on the facade and a plain inset panel under the other window. A full height portico covers the central bay of the facade. Four square brick columns with corbelled capitals, all painted white, support a wooden-shingled pediment. The ground level floor is made of octagonal concrete blocks. There is a 2-light

rectangular transom above the wide double entrance doors. Access is through a round-arched door with concrete keystone and endblocks and a half-round transom. The 1-storey back porch originally overlooked the Updike Brickyard. It has a low-pitched hip roof covered with standing-seam metal, with boxed cornice and plain frieze, supported by four slender Tuscan columns. It has a concrete floor.

Brief Architectural Description of Additions and Alterations N/A

Brief Architectural Description of Secondary Resources:

Potentially Contributes to Historic District:

Potentially Associated with NR Multiple Property:

Architectural and Historical Summary:

HISTORICAL DESCRIPTION

In 1899 Robert L., Walter G., and E. Byrd Updike purchased 6 3/4 acres comprising a large part of the proposed Olinda subdivision on the old Orangedale estate (DB 14-166). All three were associated with their brother in the Eston Updike Brickyard just north of this tract. Robert L. Updike bought his brothers' share of the property and built this house in 1904, according to tax records. Updike died in 1937 (City WB 4-329), and the house was sold in 1940 to George M. Marshall, Lula Mae Marshall and Nellie Lewis Patterson (City DB 103-163). Mrs. Patterson bought the others' shares in 1957 (DB 199-117). Fendol P. Carter bought the house in 1960 (DB 217-366) and sold it to William Ivar Mawyer in 1978 (DB 396-820). He has subdivided the 5

1993: Keith O. Woodward purchased the property in 1987 (DB 498-777). This house has been used as a rental property for 40 years, but has been maintained in good condition.

Additional References: City DB 370-289.

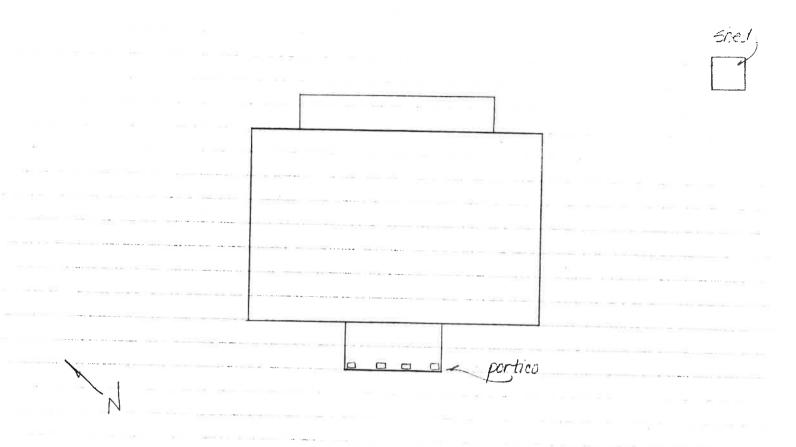
SIGNIFICANCE & RELATION TO EVALUATION CRITERIA
The Robert L. Updike House is an interesting vernacular
interpretation of the Colonial Revival style. It is listed
individually on the National Register of Historic Places as
a member of the Charlottesville Multiple Resource Area. The
house, built in 1904, is unusual for its style in that it
was most likely designed by its builder-owner, and is
probably the largest "vernacular" Colonial Revival house in
Charlottesville. Of special interest are the unique brick
columns, obviously built of that material because the owner
was the proprietor of a brickyard adjacent to this property.

Type of Record Citation

City Records Charlottesville City Deed Books and Will Books Interview William Ivar Mawyer

Interview Fendol Carter

PHOTOGRAPHIC/DRAWINGS DOCUMENTATION									
MISSING DATA ELEMENT									
Media VDN	HR Neg # Frames Date								
B&W 35mm photos	13469 13 - 16 1/ /1994								
CRM MANAGEMENT EVENTS									
MISSING DATA ELEMENT									
CRM Event	Agency/Organization	Date							
Survey IPS data entry-PAV	Community Development-Bibb/Huppert	/ /1980							



Prospect Are.

ANN HUPPERT

CITY OF CHARLOTTES VILLE COMPUTATION DEVELOPMENT

SUSAN E. SMEAD

PRESERVATION ASSOCIATES OF VIRGINIA

JANUAR!

LANDMARK



SURVEY

annexed 1916

Robert L'Undike House

IDENTIFICATION

Street Address: 620 Fragget ave

Map and Parcel: 25 2 2

Census Track & Block:

Present Owner: Yn Quar Manyer
Address: 15 15 Royley de Box 67, Monthback
Present Use: residence

Original Owner:

Original Use:

BASE DATA 6

Historic Name:

Date/Period: 1904 Charles

Style: Colonial Revival

Height to Cornice: Height in Stories: 🤫

Present Zoning: R-2 Land Area (sq.ft.): 5.25 00 .43 00

Assessed Value (land + imp.): 19,800 +14,800 = 34,600

ARCHITECTURAL DESCRIPTION

- (formerly 620 7/2 Street)

HISTORICAL DESCRIPTION

GRAPHICS

CONDITIONS

SOURCES

radivision 401-260 1978 xulivision 397-202 396-820 Was Ivar Mawyer 1978 \$105,000 plat 396-877 piece to city 12/23/75-370-289 Fendal P. Carter 217-366 1/23/60 2 track G. Benton Patterson maringon 8/7/59 199-117 Nellie Lewis " 5/20/57 Geo B. Moudall 103-163 Olinda subdir street re-named "/16/10 1 balk, O basement built 1904 Built. ser file for plan 33.2 x 42,5 house

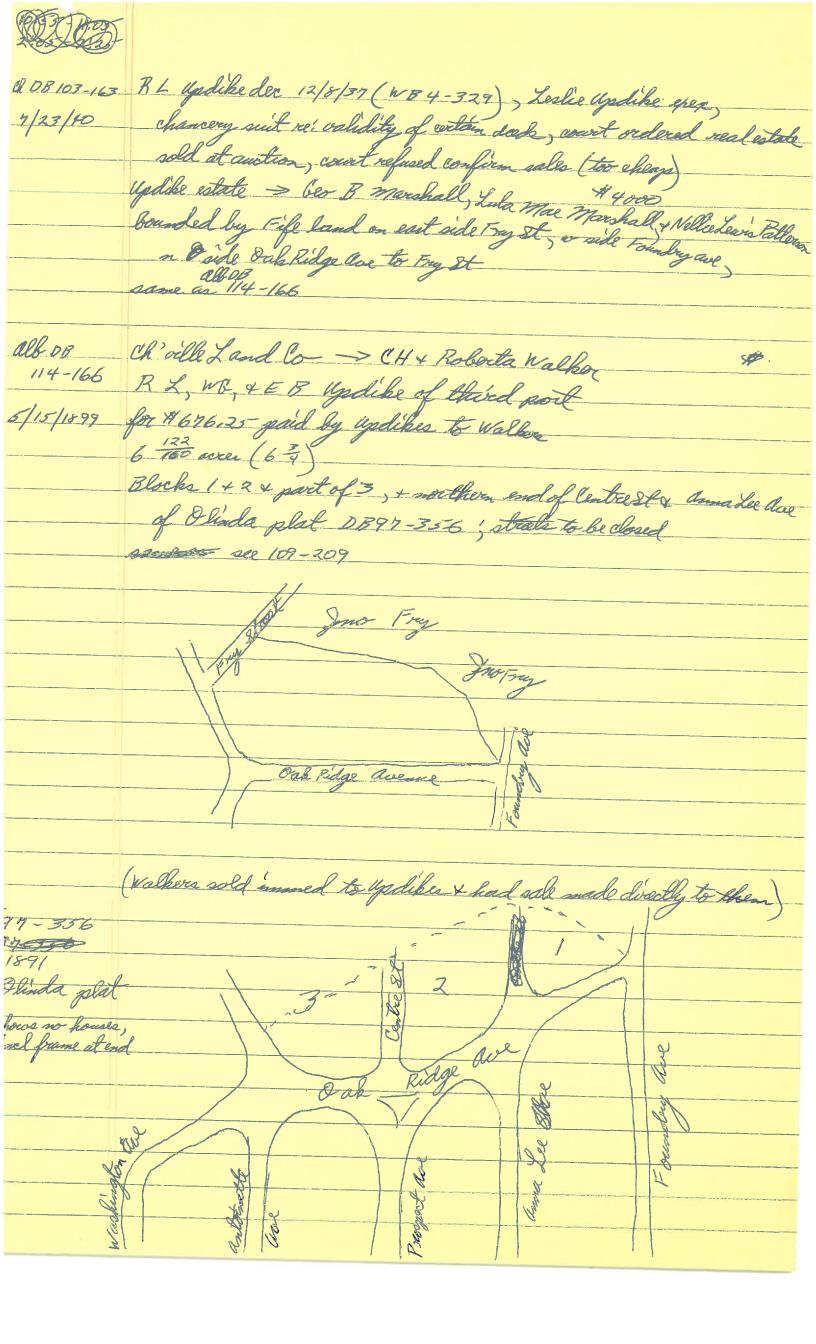
1904 cornerstone

Mrs. Rhodes lived there 47 yr, moved to White Hall hat beautiful inside, lavely staincase

plans preserve it ash Fendol Carter on Rugby and 5-4523

Mrs. Rhodes in his sister

all brick for Updibo 2. 12 Von Lvar Manyer! North Garden 3-2765 all brick for Updike Brick Yard according to tax seconds it was built in 1904. No indication that anolder bldg was renovated, relarged or rebuilt Samuel F. Rholes Call bro Fendol Carter 5-4523 Fendol Carter called section Orangedale, house had no name



17-356	gg age	W Verification and the second of the second						
1891 Plinda plat	0	del (1) la communicación de la companya de la comp					man of the second secon	
Flinda plat								
								The second of th
		1				100		
WELL T							and place for the first of the	
	ggi yagan daga atau atau atau atau atau atau atau a		6					ay i yar ahar a mada di iy
							manufactura (L. m. 1800). In antiference — The Park Magneton to represent the Special States of Section 1.5 & Mills.	
							and the second	
3-1								Special and a publishment of the state of th
The state of the s								May My make part of the second second second
A Representation of the second								
to the same of the								and the state of t
							gag salanigaliganian rasi in rasi mana quandidan (ng pagamana rasi sa may ngga buming gagana asaw sa na	
							The state of the s	-
the control of the co	3 1	A Tell.					and the state of t	and the second s
					-		and the second of the second o	
							and the second s	
Van die								
respective to the property of the second seco							The second secon	
	a section of the sect						and the state of the	
A Marrier profess resistance provides described for the Marrier and professional profession of the Association and Association	a de participa de la compansión de la comp							
			- 5.4			10.		
his statements for the parallel statement of the first statement of the Artifact of the Artifa					Company of the Compan		of all in	
				and a second sec	.,			

DOC CHO CONTRACTOR 72 + Prospect 2-storey, 3-bay, double pile low brick foundation, prob 0 basement water table = 6 proj cowses shallow (= 2) brick 6- e am bond above "1904" on inset panel under 1st level window N bay facade, plain panel under E steen gable roof, 55m proj laver & vergos, bool cornice of returns, plain board frieze 4 int end chimneys, capped, the uf stringeresse windows 1/1, arch trim, wooden sills promerete lintels, shorter at 2nd level; & still shorter & amaller in allie south portico

full-height portico model shingled in front of Vic pierred

cornice & friege match roof

4 st tapering brick growings uf corbelled capitals,

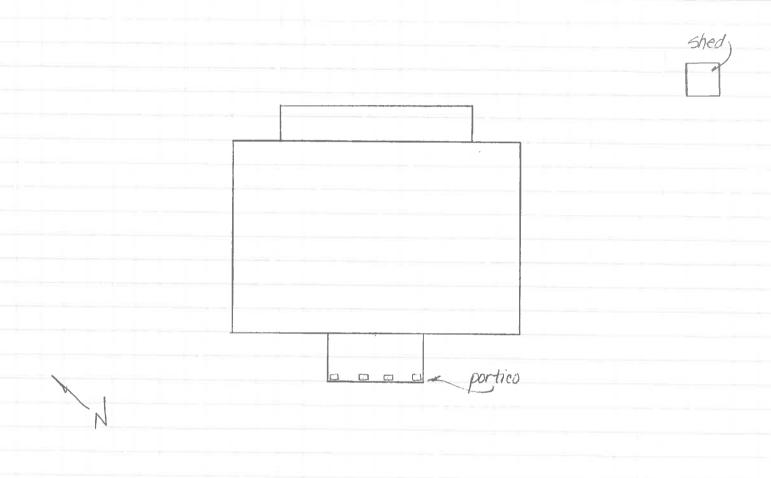
set on low concrete blocks, granted white floor oct convete blocks wide double ent, doors, 2. l'rect brusson small hanging balcony under portico

iron balustrade = fince or formate tronal remished poste

round riched of conc. kegetone x end blocks

access by door or 1/1/1 window, Ind level, center bay transan

morth eleca north poul - overlooked bick yard very low hip roaf, 55 m, bojed ennie, pl frige 4 slender Tuscan columns, no balastude concrete floor cent door we transon 2- flight open stårr in plat hall, back hall behind, mice Vic balastrade



Prospect Ave.

ANN HUPPERT

CITY OF CHARLOTTESVILLE COMMUNITY DEVELOPMENT


SUSAN E. SMEAD


PRESERVATION ASSOCIATES OF VIRGINIA

JANUARY 1994









Name ROBBET L. UPPIKE HOUSE, 104-235

Town CHARLOTTESVILLE

County ____

Photographer ANN C. HUPPEET

Contents 3 ext. VIEWS OF HOUSE, I DE

THISTMEMO

