

10th and Page Neighborhood Park, City of Charlottesville Landscape Design Neighborhood Review, presented June 6, 2018





Community Development Block Grant

- Purpose is to benefit low to moderate income persons in the City
- Federal funding spending deadlines
- Setting Council Priorities (September)

10th & Page Priority Neighborhood Task Force



City of Charlottesville Citizen Participation Plan

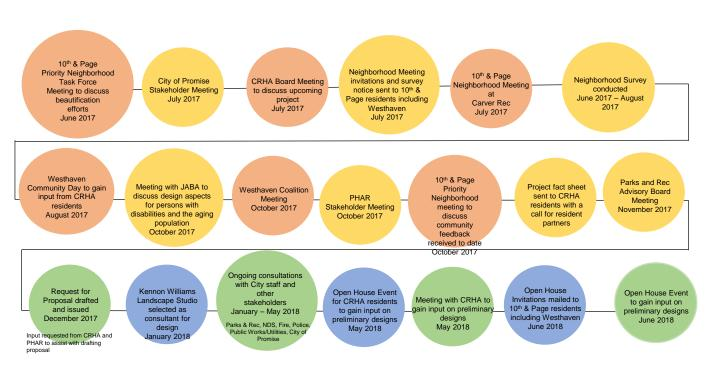


10th & Page Priority Neighborhood Subcommittee (Residents)



Adopted: July 18, 2016

Community Engagement Process



- 1. CREATE OPEN GREEN SPACE
- 2. CREATE MULTI-GENERATIONAL SPACE
- 3. CREATE GATEWAY (ENTRANCE) TO THE NEIGHBORHOOD
- 4. CREATE COMMUNITY GATHERING SPACE/SOCIAL SPACE (incl. movie screenings)
- 5. DESIGN FOR PUBLIC SAFETY AND CRIME PREVENTION IN PARK:
 - IMPROVE LIGHTING
 - IMPROVE SIDEWALK SAFETY
 - FEWER ACCESS POINTS
 - USE COMMUNITY POLICING THROUGH ENVIR. DESIGN (CPTED) PRINCIPLES
- 6. TELL THE NEIGHBORHOOD HISTORY
- 7. PROVIDE SIGNAGE AND ART
- 8. PROVIDE VEGETATION (trees, flowering plants etc.)
- 9. LOW MAINTENANCE AND CLEAN FURNISHINGS AND PLANTINGS











PROPERTY LINE SKETCH







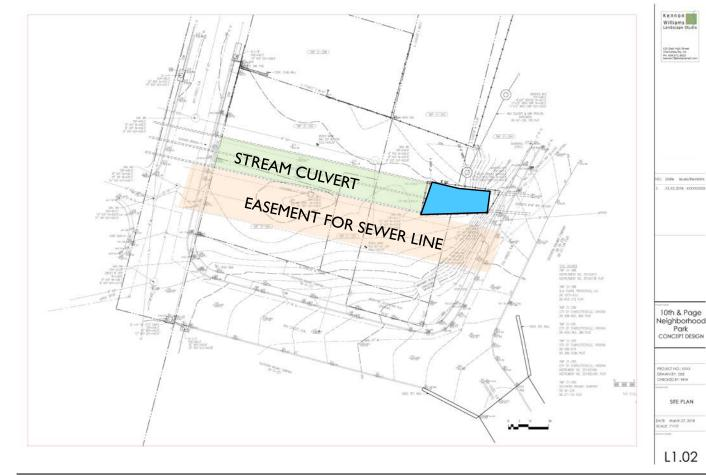
NEIGHBORHOOD CONTEXT







PROPERTY LINE SKETCH







UNDERGROUND INFRASTRUCTURE







EXISTING SITE







EXISTING SITE





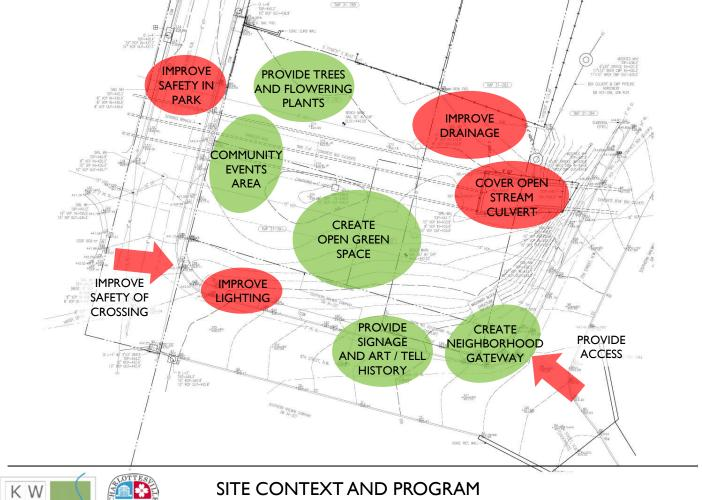


EXISTING CULVERT

- 1. CREATE OPEN GREEN SPACE
- 2. CREATE MULTI-GENERATIONAL SPACE
- 3. CREATE GATEWAY (ENTRANCE) TO THE NEIGHBORHOOD
- 4. CREATE COMMUNITY GATHERING SPACE/SOCIAL SPACE (incl. movie screenings)
- 5. DESIGN FOR PUBLIC SAFETY AND CRIME PREVENTION IN PARK:
 - IMPROVE LIGHTING
 - IMPROVE SIDEWALK SAFETY
 - FEWER ACCESS POINTS
 - USE COMMUNITY POLICING THROUGH ENVIR. DESIGN (CPTED) PRINCIPLES
- 6. TELL THE NEIGHBORHOOD HISTORY
- 7. PROVIDE SIGNAGE AND ART
- 8. PROVIDE VEGETATION (trees, flowering plants etc.)
- 9. LOW MAINTENANCE AND CLEAN FURNISHINGS AND PLANTINGS



































SITE DETAILS: BENCHES & TABLES- Places to sit and be together






























SITE DETAILS: FENCING























SITE DETAIL OPTIONS:TREES























SITE DETAILS: HISTORICAL MARKERS

DESIGN OPTION A



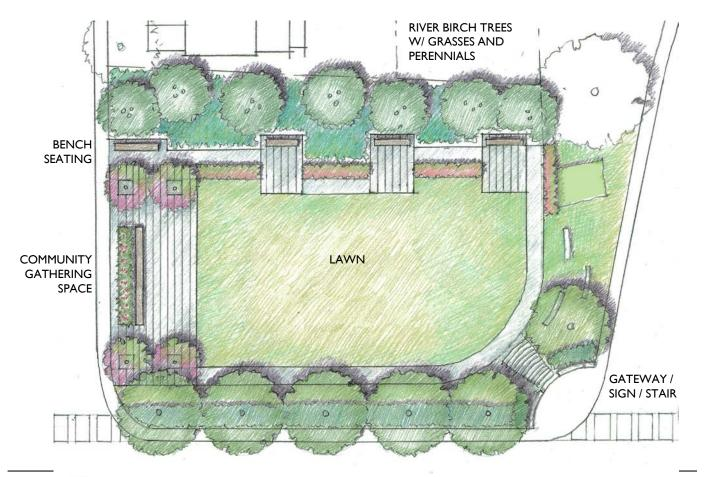








PLAN OPTION A







PLAN OPTION A







PRELIMINARY 3D VIEW OF OPTION A







PRELIMINARY 3D VIEW OF OPTION A



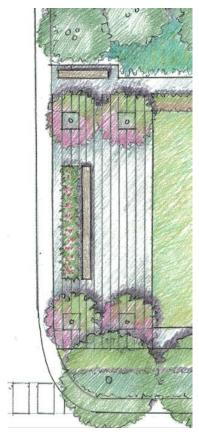














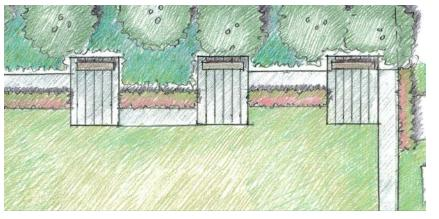












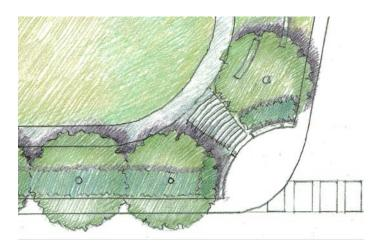




















PLAN OPTION A

DESIGN OPTION B











PLAN OPTION B







PLAN OPTION B







PRELIMINARY 3D VIEW OF OPTION B




















PRELIMINARY 3D VIEW OF OPTION B















PLAN OPTION B: COMMUNITY EVENTS





















PLAN OPTION B













PLAN OPTION B







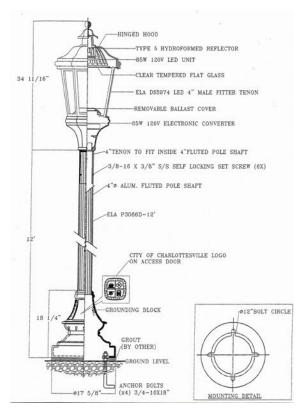












CHARLOTTESVILLE STANDARD SIM TO 10TH & PAGE



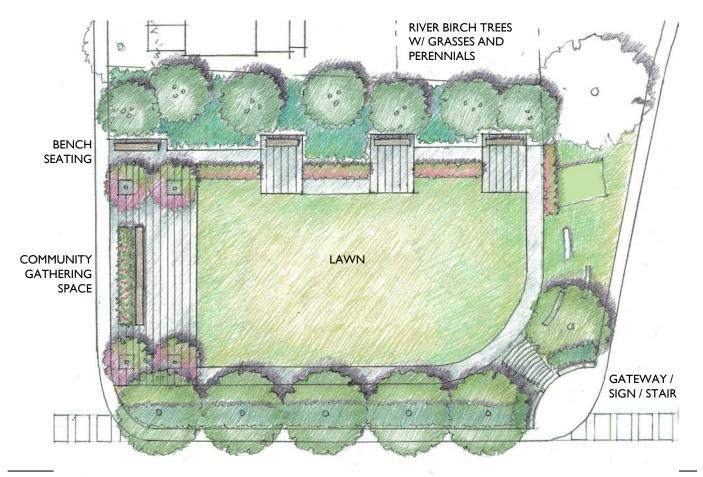


PERGOLA MAY HAVE INTEGRAL DOWNLIGHTS





SITE DETAIL OPTIONS: LIGHTING







PLAN OPTION A







PLAN OPTION B



