VIRGINIA MATC

UIRGINIA URGINIA	VIRG	INIA		File no.104-71
	HISTORIC LANDMA	RKS CO	MMISSION	Negative no(s). 50 66 (3)
MPER TIL	SURVEY	FORM		
Historic name County/Town/C Street address o	City Charlottesville, Va. rroute number 118 10 St. I	Common name IW		
	arlottesville, East, Va	Date or period Architect/build Source of name	ler/craftsmen	
Present owner a	ddress	Source of date Stories		
Present use res Acreage	sidence	Foundation an	d wall const'n	
State condition	of structure and environs good	Roof type		
	threats to structure eological interest			
Architectural de taking care to p	tigated for possible register potential escription (Note significant features point out aspects not visible or clear ist any outbuildings and their approx	of plan, structur from photograp	al system and interio hs. Explain nature an	
2 1 2/2	8: wood shingle. 2 stor; bay. 1 story 2 bay. Verna 2, door with transom lig story south end addition	acular. c. nt. 1 south	1900. south b end exterior	ay entrance.
1				
	2			
Interior inspect				,
Historical signif	ficance (Chain of title; individuals, far	nilies, events, et	c., associated with th	e property.)
~ ~				
1				
		2000		

Form No. VHLC-01-004

STREET ADDRESS: 118 10 1/2 Street, NW
MAP & PARCEL: 10-46
CENSUS TRACT AND BLOCK:
PRESENT ZONING: B-3
ORIGINAL OWNER: J. Esten Moon & Thomas S. Moon
ORIGINAL USE: Residence
PRESENT USE: Rental Property (Residence)
PRESENT OWNER: John H. Pleasants, Jr.
ADDRESS: 909 Ridge Street
Charlottesville, Virginia 22901
HISTORIC NAME: Moon-pleasants House
DATE/PERIOD: c. 1883-1893, 1920's
STYLE: Vernacular
HEIGHT (TO CORNICE) OR STORIES: 2 Storeys
DIMENSIONS AND LAND AREA: $51' \times 73'$ (3725 sq. ft.)
CONDITION: Fair
SURVEYOR: Bibb
DATE OF SURVEY: Summer 1986
SOURCES: City/County Records
1877 Gray Map of Charlottesville
Sanborn Map Co 1896, 1920, 1929-57

ARCHITECTURAL DESCRIPTION

This side hall plan house is two storeys tall and 2 unequal bays wide. The front section is single pile, but a 2-storey wing which covers the entire rear elevation Part of its first storey is probably original. makes the house double pile. te house is set on a low brick foundation. The walls are covered with wooden shingles painted a brick olive green with deep cream trim. The low-pitched T-shaped gable roof is covered with standing seam metal. It has projecting eaves and verges and exposed rafter ends. There is a brick exterior end chimney with a small cap and one set of weatherings at the south end of the front section. There are two small chimneys in the rear wing. Windows are double-sash, 2-over-2 light, with plain trim. A one-storey veranda covers the facade. It has a low hip roof covered with composition roofing with boxed cornice, a plain frieze, chamfered square posts, a simple balustrade, and a concrete floor. There is a single-light transom over the 6paneled entrance door at the northern end of the facade. A 2-storey addition with a low-pitched shed roof covers the southern side of the rear section of the house. 1+ has almost square 6-light hinged-sash windows. There is a door with a small and primative entrance porch on its southern elevation. A one-storey shed-roofed back porch has been enclosed. All of these additions are wooden-shingled.

HISTORICAL DESCRIPTION

J. Esten Moon & Thomas S. Moon purchased a lot on University Street (West Main) in 1879 (ACDB 74-344, 81-130). Tax records show no buildings on the lot at that time, although the Gray map apperas to shown two in 1877. According to tax records, something was built in 1885, and there was more construction on this lot and an adjacent one at Tenth and West Main in 1891 and ;1893. The 1896 Sanborn Map shows

1

the two houses at 110 and 118 10 1/2 Street and a sawmill on the other lot. Thomas S. Moon received this house when they divided the property in 1903 (City DB 14-63), and he sold it to his sister (?) Pochuntas Pleasants in 1920 (DB 36-218, 45-250). From the Sanborn Maps, it appears that she enlarged the rear wing before 1929. Her family occupied the house for many years and it is now owned by her son John H. Pleasants, Jr., and is used as rental property (DB 232-457).

2

Page No. 1	IPS (INTEG	RATED PRESERVATION S	OFTWARE) 05/20/1996
RECONNAISSANCE LE	VEL SURVEY REPO	DRT	
,	DEPARTME	ENT OF HISTORIC RESOU NAISSANCE SURVEY FOR	
DHR Idenfication	Number: 104-032	25	
Other DHR Number:		Property Date(s)	1890 ca
PROPERTY NAMES Moon-Pleasants Ho	ouse (118 10-1/2	2 St. NW)	EXPLANATION Historic/Location
County/Independen State: Virginia Magisterial Distr			el: 10-46
USGS Quad Map Nam	e: CHARLOTTESVI	ILLE EAST	
UTMs of Boundary: Center UTM:			
Restrict location	and UTM data?	N	
		ADDRESSES	
Number Th	oroughfare Name	e	Explanation
118 - 10	-1/2 St. NW		
Vicinity: Tow	n/Village/Hamle	et:	
Name of National	Register Histor	ric District:	
Name of DHR Eligi	ble Historic D	istrict:	
Name of Local His	toric District	:	
Physical Characte	er of General Su	irroundings: City	
Site Description/ Fragmentary res the front walk	sidential neighb	porhood, small front	yard. A concrete step of
Ownership: Privat	e	NR Resource Type	: Building
		WUZITS	
Seq. #	# of	Wuzit Types	Historic?
1.0 2.0	1 1	Single Dwelling Shed	Historic Non-historic
TOTAL: Histori Non-His	ic: 1		

PRIMARY RESOURCE EXTERIOR COMPONENT DESCRIPTION

PRIMA	RY RESOURCE EXTERIOR CO	OMPONENT DESCRI	PTION
Component	# Comp Type/Form	Material	Material Treatment
Structural System Roof Window(s) Foundation Chimney Porch	<pre>0 Frame 0 Gable: side 0 Sash, double-hung 0 Masonry 0 Exterior end 0 1-story, 2-bay INDIVIDUAL RESOURCH</pre>	Brick Wood	Shingle Standing Seam 6/6 Stucco Stretcher Bond Posts (square)
with a two-bay fron	struction: 1890 ca Records Late Victorian ouse has a standard 19 t elevation that sugge re balusters and chamfo	sts a side-pass	y one-room-deep form sage plan within. The
Condition: Fair Threats to Resource:	None Known		
the original weathe	Description: ed in wood shingles pa erboards. Two- and one- was being remodeled a	story additions	s have been made to
Number of Stories: Interior Plan Type: Accessed?	2.0		
Interior Description:			
Behind the house st	dary Resources to Prop ands a one-story concr quarter 20th c.) with a	ete-block outbu	uilding (probably pof.
DHR Historic Context:	Domestic		
Street corridor. Th lot owned by J. Est	nt: ntes in general to the ne house was apparently ten and Thomas S. Moon. / his sister) in 1920.	built between	1883 and 1893 on a
	GRAPHIC DOCUMEN	TATION	
Medium	Medium ID #	Frames	Date
B&W 35mm Photos B&W 35mm Photos	14633 14634	6 - 31 - 33	2/ /1996 2/ /1996

PRIMARY RESOURCE EXTERIOR COMPONENT DESCRIPTION

Component	#	Comp Type/Form	Material	Material Treatment
Structural System Roof Window(s) Foundation Chimney Porch	0 0 0 0 0	Frame Gable: side Sash, double-hung Masonry Exterior end 1-story, 2-bay	Wood Metal Vinyl Brick Wood	Shingle Standing Seam 6/6 Stucco Stretcher Bond Posts (square)

INDIVIDUAL RESOURCE INFORMATION

SEQUENCE NUMBER: 1.0 WUZIT: Single Dwelling Primary Resource? Yes Estimated Date of Construction: 1890 ca Source of Date: Local Records Architectural Style: Late Victorian Description: This much-altered house has a standard 19th-c. two-story one-room-deep form with a two-bay front elevation that suggests a side-passage plan within. The porch features square balusters and chamfered posts. To the rear is a two-story wing with brick flues.

Condition: Fair Threats to Resource: None Known

Additions/Alterations Description:

The house is sheathed in wood shingles painted green that apparently replace the original weatherboards. Two- and one-story additions have been made to the rear. The house was being remodeled at the time of survey.

Number of Stories: 2.0 Interior Plan Type: Accessed?

Interior Description:

Relationship of Secondary Resources to Property: Behind the house stands a one-story concrete-block outbuilding (probably dating to the 3rd quarter 20th c.) with a front-gable roof.

DHR Historic Context: Domestic

Significance Statement:

This house contributes in general to the historic character of the West Main Street corridor. The house was apparently built between 1883 and 1893 on a lot owned by J. Esten and Thomas S. Moon. Thomas sold the house to a Mrs. Pleasants (possibly his sister) in 1920.

GRAPHIC DOCUMENTATION

Medium	Medium ID #	Frames	Date
B&W 35mm Photos	14633	6 -	2/ /1996
B&W 35mm Photos	14634	31 - 33	2/ /1996

BIBLIOGRAPHIC DATA

Sequence #: 1.0 Bibliographic Record Type: Local Records Author: City of Charlottesville Citation Abbreviation:

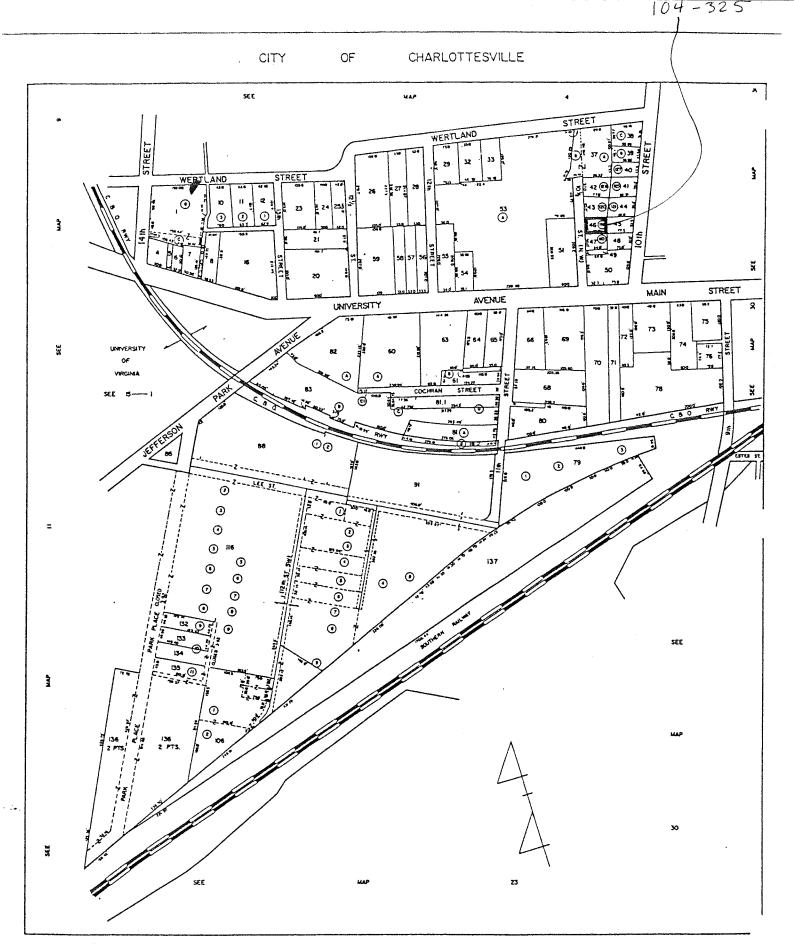
Charlottesville Architectural and Historic Survey files Notes:

CULTURAL RESOURCE MANAGEMENT EVENTS

Date: 2/ /1996 Cultural Resource Management Event: Reconnaissance Survey Organization or Person: J. Daniel Pezzoni, Preserv Consult ID # Associated with Event: CRM Event Notes or Comments:

MAILING ADDRESS

Surveyor's Notes:



SCALE : 1" + 100'

SECTION 10

Where is data filed at DHR?	reconnelssence main screen 1 of 7	
DHR Iden. #	Property date	n(s)
Other DHR ng		1 • 1 • 1 • · · · · · · · · · · · · · ·
	Property Nanies	
Seal Moon- Mea	sants House Explanation.	
· Addross Alternate spol		toric/location Original
Address Alternate spec		ation VLR listing
Alleged Descriptive		Listing
Alternate name Former	Historic/current NR	HP listing
Countryllod City	Tax Parcet N	10- 4 2. C
County/Ind. City StateVA Virginia		
USGS Quad Map Name	UTMs of Bou	indaεγ
Center UTM-Zone/East/North	1	
	recordered and server 2 -4 7	
Restrict Location and UTM data?	reconneissance mein ecreen 2 of 7	
	Addresses	
# # Suffix Thoroughters Name	. NW Explanation	
110 10-2 57		
Sequence Number	Address Superfield Screen Address Explanation	
Main Street Number	Alternate	Name Change
Number Sulfix	Current	Number Change
Street Name		
Vicinity of: Town/Village/Hamlet		
·	ame of National Register Historic District	
·	ame of National Register Historic District Name of VDHR Elicible Historic District	
·	Name of VDHR Eligible Historic District	
·		
·	Name of VDHR Eligible Historic District Name of Local Historic District	
1	Name of VDHR Eligible Historic District Name of Local Historic District reconnelssance main screen 3 of 7	
Physical Character of General Surrounding	Name of VDHR Eligible Historic District Name of Local Historic District reconnelszance weln zorgen 3 of 7	wo Villaga
Physical Character of General Surrounding City Hamlet	Name of VDHR Eligible Historic District Name of Local Historic District reconnelszance main screen 3 of 7 Rural Suburban To	wn Village
Physical Character of General Surrounding City Hamlet	Name of VDHR Eligible Historic District Name of Local Historic District reconnelssance main screen 3 of 7 Rural Suburban To e Description/Notable Landscape Features	4
Physical Character of General Surrounding City Hamlet	Name of VDHR Eligible Historic District Name of Local Historic District reconnelssance main screen 3 of 2 Rural Suburban To e Description/Notable Landscape Features	<u>k</u>
Physical Character of General Surrounding City Hamlet	Name of VDHR Eligible Historic District Name of Local Historic District reconnelssance main screen 3 of 7 Rural Suburban To e Description/Notable Landscape Features	<u>k</u>
Physical Character of General Surrounding City Hamlet built up, b. LCUS	Name of VDHR Eligible Historic District Name of Local Historic District <i>Leconnelssance meln screen 3 of 7</i> Rural Suburban To e Description/Noteble Landscape Features	<u>k</u>
Physical Character of General Surrounding City Hamlet 	Name of VDHR Eligible Historic District Name of Local Historic District reconnelssance main screen 3 of 7 Rural Suburban To e Description/Notable Landscape Features NR Resource Type	Ł
Physical Character of General Surrounding City Hamlet built up, bucksei Ownership F Public Foderal P Private	Name of VDHR Eligible Historic District Name of Local Historic District reconnelstance main screen 3 of 7 Rural Suburban To e Description/Noteble Landscape Features NR Resource Type	S Site
Physical Character of General Surrounding City Hamlet 	Name of VDHR Eligible Historic District Name of Local Historic District reconnelstance main screen 3 of 7 Rural Suburban To e Description/Noteble Landscape Features NR Resource Type	Ł


.

Component _#_	Comp Tung/Form	e Exterior Component Description Material	Material Treatment
himney(s)	Job and	ext br.	strate
iolymns			
comice			
former(s)			< tucco e d
oundation	mas		, unit a
zorch	1-5 2-b	we we	
1001	775/1	ide me	A lastro
walls/,	, pv		1 6/6
windows /	518-7	VIErj	
	ladivid	ual Resource Information	
Soa. # Wuzit	1111111	Erimary?	Date Bull
0	Individual	Resource Superfield Screen	/uzit
Sequence Number Primary Resource?			· · · · · · · · · · · · · · · · · · ·
Estimated Date of Constr		S	ource of Date
Architectural Style			
Art Deco	French Colonial	Late Gothic Revival	Prairie School
Beaux Arts	French Renaissance	Late Victorian	Pueblo
Bungalow/Craftsman	Georgian	Mid-19th C.	Queen Anne
Chicago	Gothic	Mission/Spanish	Rensissance
Classical Revival	Gothic Revival	Colonial Revival	Romanesque Second Empire
Colonial	Greek Revival	Mixed (more than 3 styles	Shingla Style
Colonial Revival	International Style	from different periods) Modern Movement	Skysciapor
Commercial Style	Italian Renaissance Italian Villa	Moderne	Spanish Colonial
Dutch Colonial	italianate	No Style Listed	Stick/Eastlake
Early Class. Rev. Early Republic	Late 19th &	Octagon Mode	Tudor Revival
Exotic Revival	20th C. Revivals	Other	
Federal	Late 19th & Early	Postmodioval English	
	20th C. Arner.		
	Movements		
	1 (1 1 1 1 1	Description	
much alta	red 1-sm	Legs Z-s hs	
	A 11 - A - 1		
porch w	champed	posts + be	<u> </u>
lund strange	hamted q	neen	
we story	partitie 9		
blocks a	Far, in fr.	ing for mer	cor bass.
		1 JARIEAS	ANTS " in front
Condition	ng variaro		cone. 5
Demolished Exce	lient Good	Good-Fair Poor	Aemodeled
Deteriorated Fair	Good-Excellen	nt N/A Rebuilt	Ruinous
Threats to Resource			
	iopment Neglect	None Known Relocation	
Deterioration Majo	r Alteration None	Public Util, Expan, Structural	Failure Vacant
2-5 400	wad Addini	ens/Alterations Description	

1

2

.



Notos or Commenta Mailing Address Superfield Screen **Record Created:** Last Updated:__ PHONE/EXTENSION: STATE: COUNTRY Individual's Category Codes Specimens (owner of specimens) Tenant Occupant Owner Notos Surveyor's Notes Data Processing Events

HONORIF:

FIRST:

LAST:

CITY:__

Informant

Date

SITE PLAN

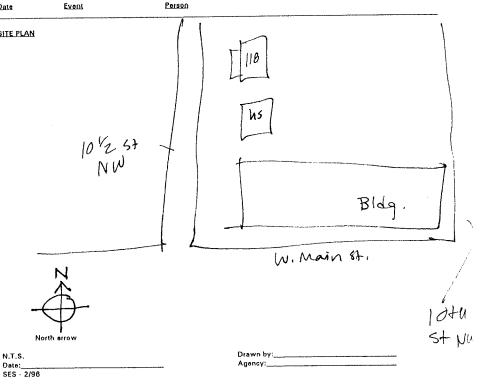
N.T.S.

Date:_

ZIP:

SUFFIX: TITLE:_

COMPANY: ADDRESS:

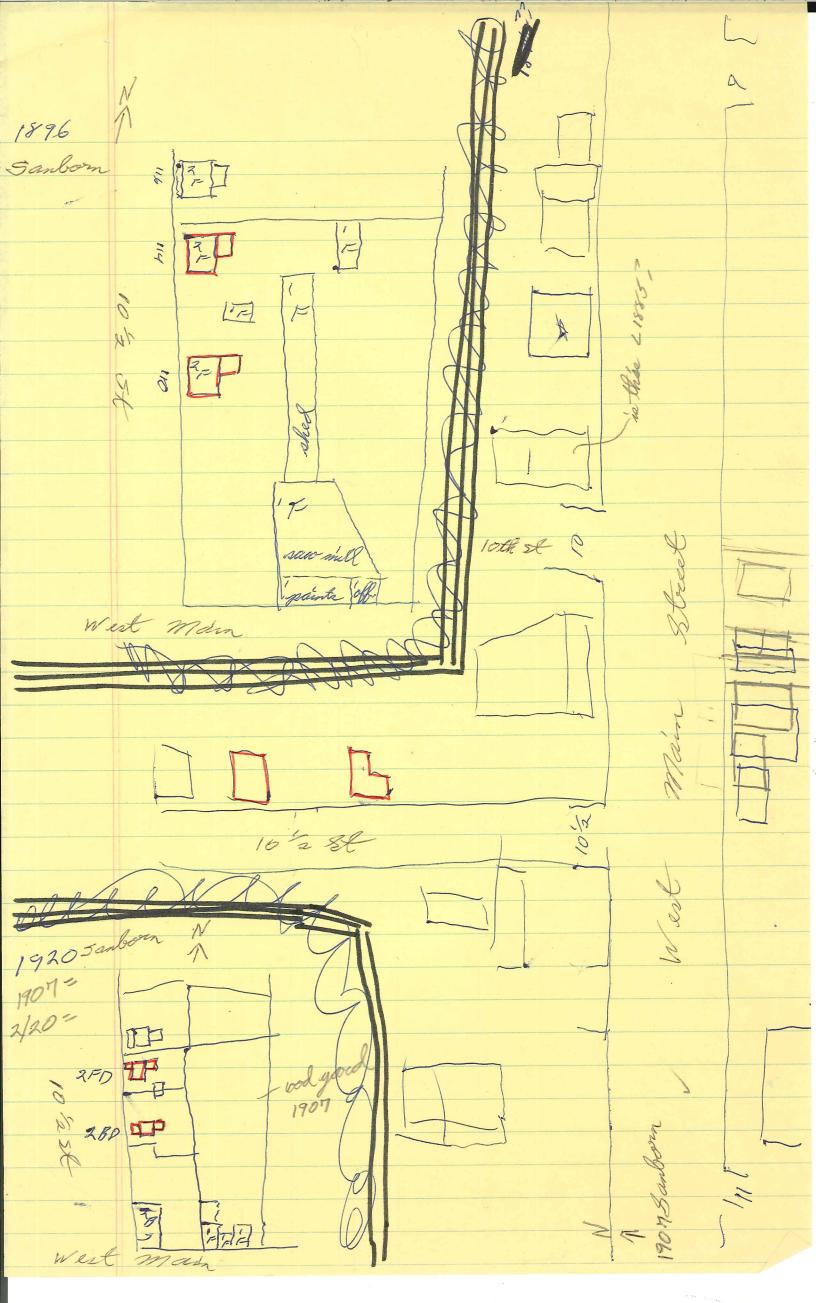


4

3

10-46 V 8-03 51×173 (3725 = 118 10'2 St NW # 543 232-457 John H, Eleaante Jr (N) 1962 NB______ " et al 1945 see D13 112-18, 1942 WB____ 4.5-250 Pocahuntas " 36-218 2-5, 60% base, 7 sooms dingles brick found, wooden walls, metal gable roof 19 -- , cheapconstr 2-5, 0 base, wooden shingled walls 1959 - gærage added old, built 1897, fair cond Moon - Pleasante House

12 11 through 11 m 1929-57 189.6 not there 1877



Statics 118 10 2 St 45-250 Thos. S. & South Moon -> Pocahontas Plasante 10/17/1923 lot bet 10th + 102 (see plat) 45-1 Pocahontas Pleasante Pleasante DB 18-80_ Ó DB 36-218 145 21 102 10 th West Main 30' 180 DB 18-80, 212100, & James Eston Moon (s) > Pocahontas Planante his niece, gift 36-218, 9/2/1920, Thos 54 South Moon -> # 100 book These 2 deeds did not incl whole lot, which is now deeded to bor This 5 moon inherited property from James Eston Moon (WB 1-239) see also dad of partition 1903, D1314-63 J. Eston Moon & Thos 5 Moon (both single) own lot 14-63 45' on Main St x 209' on 10'2 St (see plat ACD13 75-340) 1903 for JE moon 12/15/1852 (ACOB SI-130) 2 int to Those 5 moon 1) to Thos 5 Moon ! "that part on which there is a brick store-house at corner of main & 10'2 (22'2'on main X 108' N)

name al conside af system + 18 & later in Man X 5 12 2 2 21 Boni ! " That mark an Mile Benez in a Swick And the explored (Acad Hand) & Solations and "& also that part on which there is a frame residence at a N and" (51' on 10'2 × 45' on N along line of Wm Jeffices 2 at 1.50. 5. C. Salling of ent, x 50 on E along Jeffrice est 2) to Flore Smar "that purt which fronte 22'2' on Main St" (E of store) X108' IV & parcel 50' on 10'2 st x 45' "on which there is a brick dwelling" (bet Those, 5. Moon's 2 lote) J. E. Son Moon > Thos & Meon ACDB lot near usa, part of Lot II of Dimmories division, 22 acre 81-130 45" on Univ St x 208 (no mention of blog) see plat ACDB 75-340 - plat of this lat 12/15/1882 ACOB 74-344 3/13/1879, Jas Amonay & F Hodnagle - Thomas but thos 5 had goard 2 74-344 James Mr Mary, L'Maney (+ F-+ ME Hartmagle) > J. Estentron 3/13/1877 bounded on W (across alley) by non Mary MF Jek > non Julia a. Holladay on E & N by Wm Jeffices same as A CDB 60-42, 1862, fr now more B. Sharp -> Hortmagle " 62-535 867 Hartnagle -> Mooney (no mention of bldg

WB 1-239 James Eston Moon - withen & proceed 1907 -7 nephew Those 5 Moon WB3-375 Thomas 5 Moon - willen & proved to 1929 WB4-52 Sarah J. Moon - witten equal sharer; Those 5. moon, Min, C. C. Taylon, & Poachuntas Pleasent ME star Moon >1935 -41938 Pocahuntarmon Thos. 5 m. John Recents 21933 31903 -1424 m. Janah J m, Chas Richardes 449 -1923 -1929 0(1933

Tax 204 J. Easton & Thos Smoon - N side Main 150 + 300 = 450 1889-" 160 + - =160 21 -51 " 210 + 400 = 600 1891 11 1892-23 200 + 1000 = 1200 11 e p 200 + 1000 = 1200 bldg added J. Easton moon 1894 11 #1003 " 800 + " = 1800 1895,96,98599,1900 # 110 - Main + 10 2 be 500 + 500 = 1000 1901 N#1003 1903,02,01 J. Ecolon Moon Main + 10th a Sac+300=1100 ta mar - "110 10 2 St & 200 + 500 = 700 4 9 1010-1012 Main + 10'z b 300 + 1200 = 15'00 Bldg adda T. S. Moon -" # 116 10 2 88 d ",01 100 + 300 = 400 1, X 1400 + 2300 = 3700 60 500 + 500 - 1000 a 800+300 - 1100 1901 2100+300 -400 1400+1100=2500 1895-1900; 800+1000=1800 152 153-45 0,107' 201 C 208 b 22 223 1903


(looke in if howe may have been there 1885, 84, 83. Esten+Thors moon - drive - 150 1883, 82 1: Man 1883 ,40 ·· 450 + 0 =450 for Jai mang " +Thoses 1883 a ,64 a 160 + 0 = 100 11 Ren 1887 6 2) Aummary : 1880 -1883 450+0 = 450 (was house built then, or recorde corrected 3) 1884 - 1890 150 + 300 = 450 1892-1894 + 1000 = 1895-1800 total 1010 W Main 110 10'2 116 10'2 1901 300+0=300 200+500=100 100+300=400 600+800=1400 11 200 + 1200 = 1500 " + 2000 = 2600 11 2 11 11 11 1902-03 grand total Teach & Min ' 310+308 - 610 Joseph Labor 160+0 = 160 1887 - 1890 1892 - 1894 200+1000 = 1200 1895-1900 \$0 800+ " = 1800 1901-1903 800+300 = 1100 1400 + 1100 = 2.500 " + 2300-3700

118 10/2 2-5, 2- bay (5 mach wider, Nogeninge at end of farade), single for the factor of farade), single for the factor of low found. brick " large (but varies) wooden shingles santed bright dive green low gable rol, praj eaver & vorges, exposed rafter ende, ssm, at somire board et end chim 5, bick, cap ? " weathings 2/2, get then, painted dege cream 1.5 veranda covera facade, & low hig, comp. rolled reading, boyed cornice, al frize, chamfored sq zosto, simple bal, con floor also ent. fr. end, bet ent door N bay, 6- granted 2 m 2/4 panels, 1-2 transmission rear, wing (peob orig), gable - rear entered, prob coose entere rear a som int chin reax & on est souched - ranfed 2-5 adden to its 5 ade, sab-2 hinged, 1-5 med " " 1-5 ", " wing's read, " and souch uf 6/6 "


1. 47 110 10 2 St Nr George Henderson sice 13:5-65 mabel " 46 33-65 Man Martha & Gibbs 1978 - + Wilson WII + Ellen Dan Org " 47 49 1882: 45' 8208' 50 1903













14633 14634

Date 2.1996

Name <u>Moon-Pleasants House</u> (118 10/2 st NW) Town

County duar loffesville

Photographer Dan Person

Contents <u>Sextiviews</u>























