



SURVEY

	ID		N	T	IC	Δ'	triation of	10	N			
1		_										

BASE DA	Ĩ	10
---------	---	----

	JON NOT CH TTTOC OCTOC	Historic Name: Date/Period:	Watson-McGrady House cir. 1889
Census Track & Bloc	ck: 3−506	Style:	Victorian Vernacular
Present Owner: Address:	- TTT - MOTTON - TTO - T	Height to Cornice: Height in Stories:	2
Present Use: Original Owner:	H. M. Gleason	Land Area (sq.ft.):	
Original Use:	Residence	1	imp.): 3000 + 5700 = 8700

ARCHITECTURAL DESCRIPTION

A tripartite composition with its play of rooflines, this frame house is basically a central hall plan with extremely fine detailing. The bay on the projecting gable is adorned with wooden arches, pilasters, paneled spandrels, and a dentilated cornice. The fine Victorian veranda which unifies the stepped back facade has an interesting arched frieze with a floral gouged motif that is repeated in the triangular pediment over the balcony door. The console brackets at the corners and atop the capitals of the veranda are incised with the same motif. The house has interior chimneys and a tin roof. Much of the original interior trim such as mantles and doors remains.

HISTORICAL DESCRIPTION

The land on which the Watson-McGrady house is built was part of the north garden plot of the Abell-Gleason House which H. M. Gleason bought from A. P. Abell in 1886. Gleason probably built the house about the same time as the Pendleton-VanGroll House even though they are so dissimilar. The 1889 tax book which refers to Gleason's entire holdings on North First Street, and they were valued at \$3000 with a notation that buildings were added. In 1891 the property was divided with the remaining Gleason Property valued at \$1800. In 1905 Gleason sold this property to M. Louise Watson (DB 16-363) for \$2900. She held the property until 1937 when Fred L. Watson purchased it (DB 60-168). The present owners purchased the property in 1971.

GRAPHICS CONDITIONS SOURCES


LANDMARK COMMISSION DEPARTMENT OF COMMUNITY DEVELOPMENT

the second second second second

Street derras: 33 BT Sup (Directl: 33-12 Concus Prost D Blocks Present Owner: Donald McGrody Address: 30 15-Prosent Uses Residence Original Owner: Origin 1 Ups:

Listoric E mo: Doto/Pariod: Style: Height to Connice: Height to Stories: Present Coning: R-3 e k-2 Land Arc (s .St.): 52 × 106 Assessed V. Lus(1 nd+imp) 1620 + 2880 = 4500

Frame- Central hall-double pile of Kit. parch rear Gauge værk porch up tulip motig 3 stepped facade balcony over door bay window tin roof double doors corner brackets \$300 better than ajoining house




This of Krzenie Kni rvisted:


89-182 Abell to

8-92

GQ-1889 - 7 2756 3000 Buildings added H.M. Gleavon - E side Arean - 1891 bk. to Eddins 1892 -

53 × 260 #530 8001 1300 B 190 5 # 530 H.M. Gleadon 03 99- 600-1200 NO # 101 = #530 95- 600-1200





530 N 1 st St.