Photo of Cox's Row c. 1950s, from Albemarle Charlottesville Historical Society.



1960s Flyer, UVA Special Collections.

You Can Help Get Rid of Our SLUMS Vote FOR all THREE Housing Sites




Vote FOR all THREE Housing Sites on Tuesday, May 9th, and rid Charlottesville of its biggest slum area


D0D0D0D0D0D0D0D

Read this Booklet for the answers to some of the questions being asked about Public Housing and Slum Clearance . . . LEARN THE TRUTH!

Citizens Slum Clearance and Public Housing Committee

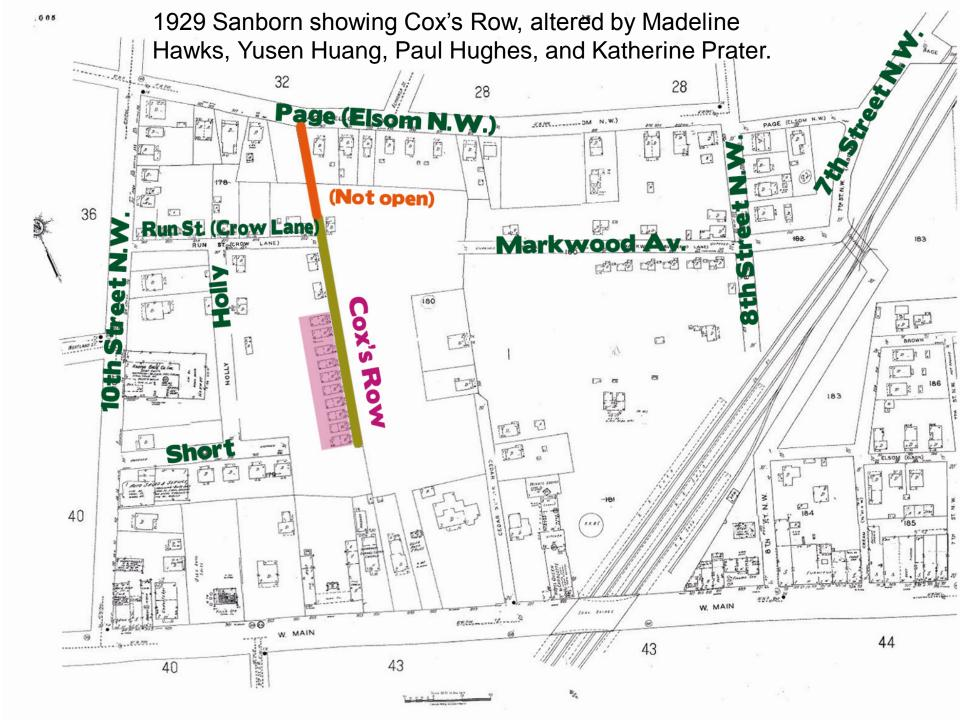
1960s Flyer, UVA Special Collections.

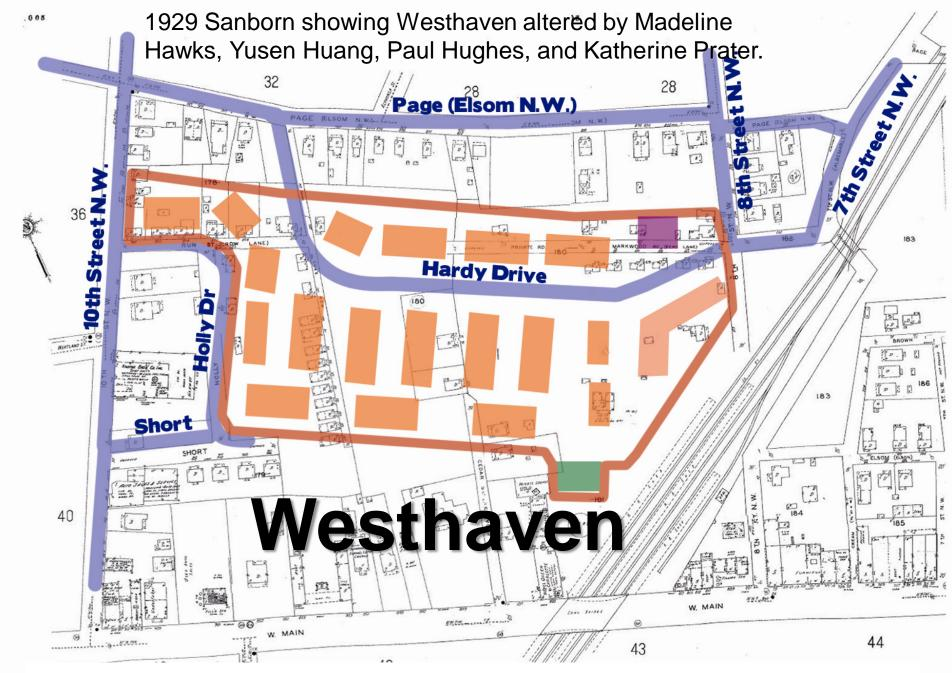




VOTE FOR HOUSING SITES

Civic League of Charlottesville and Albemarle





126-unit, 19-building, almost-10-acre, \$2 million

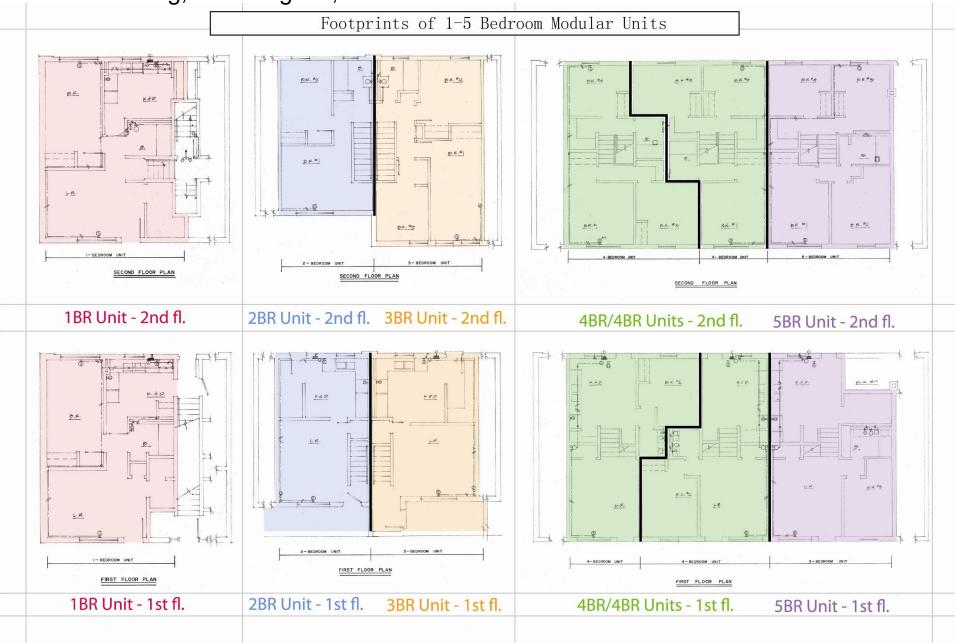
Photo of Westhaven c. 1960s, from Albemarle Charlottesville Historical Society.



Westhaven in Construction , 1963, From Rip Payne Collections, Albemarle Charlottesville Historical Society.

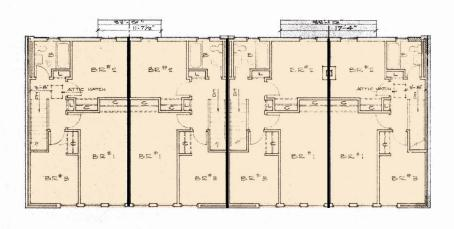


All maps courtesy of Charlottesville Housing Authority altered by Madeline Hawks, Yusen Huang, Paul Hughes, and Katherine Prater.

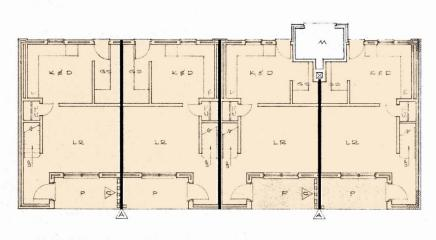




Type B: Building 13



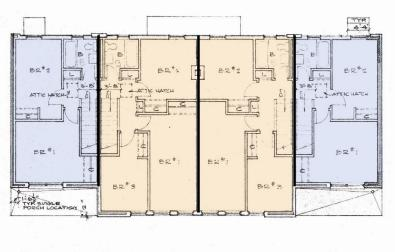
TYPE B - SECOND FLOOR 19 13



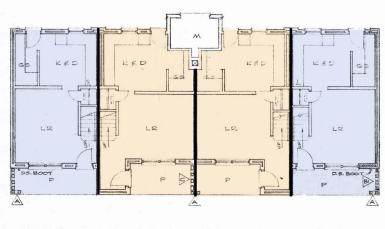
TYPE B .FIRST FLOOR. 1213



Type C: Buildings 2, 3, & 14



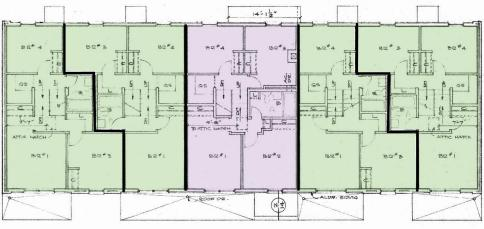
TYPE (-SECOND FLOOR - 1952, 3, \$14



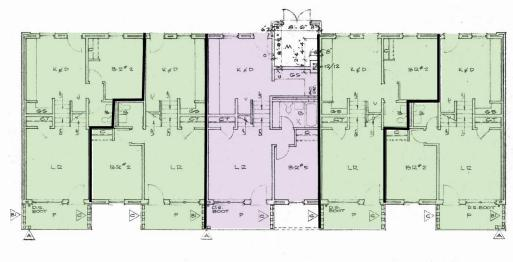
TYPE C OFIRST FLOOR - MOS 2,3, \$14



Type D: Building 16



TYPE) -SECOND FLOOR - 1216



TYPE D -FIRST FLOOR- 1216

KEY

1BR Unit

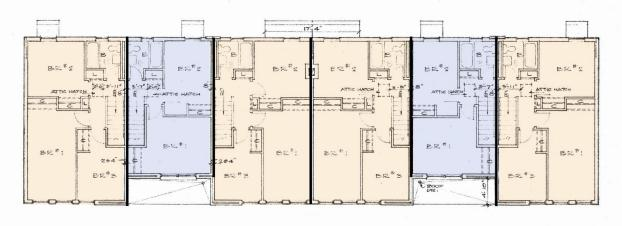
2BR Unit

3BR Unit

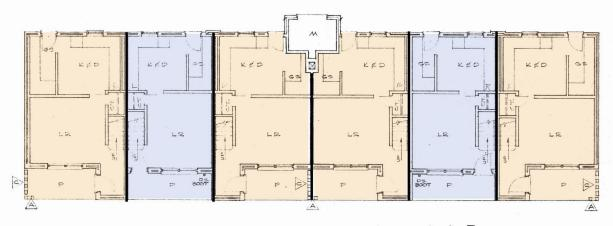
4BR Unit

5BR Unit

Type E: Buildings 1, 4, 5, 8, & 11



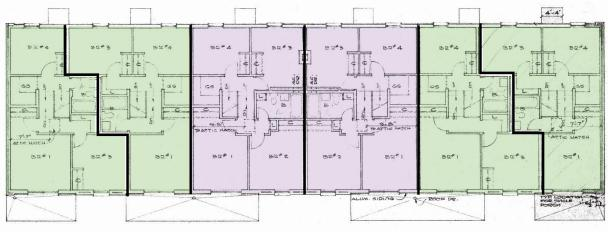
TYPE [-SECOND FLOOR - 125], 4, 5, 8 \$ 11



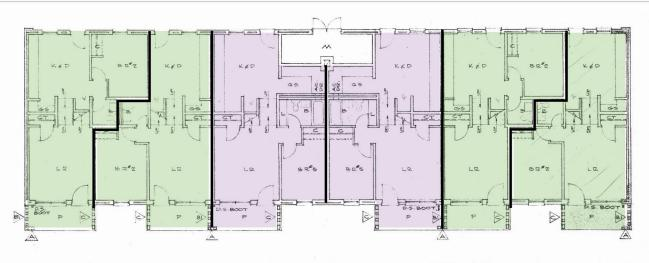
TYPE [- FIRST FLOOR - 705 1,4,5, 8 \$ 11



Type F: Buildings 17 & 18



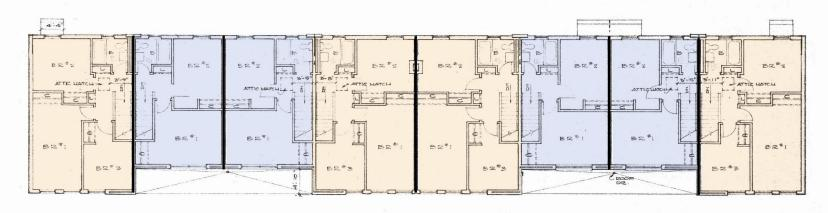
TYPE F - SECOND FLOOR - 17 \$18



TYPE F - FIRST FLOOR - 12 17 \$ 18



Type G: Buildings 6, 7, 9, 10, & 12



TYPE G - SECOND FLOOR - 12 6,7,9,10, \$ 12



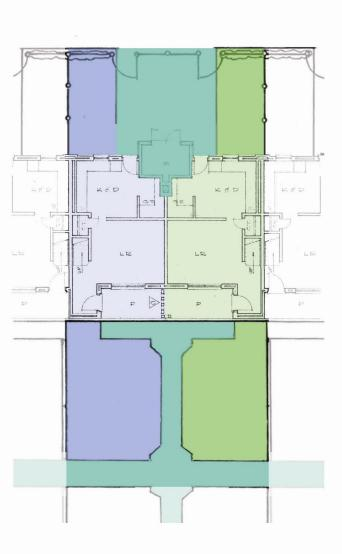
Type H: Building 15



Buildings on Site, Coded by Unit Type



Communal Oudtoor Space Shared by Two Units



KEY

Unit 1
Unit 2
Communal

Photos and comparison by Madeline Hawks, Yusen Huang, Paul Hughes, and Katherine Prater.

Communal Space and Enclosure of 1BR vs. Larger Units



Undivided front lawns



Undivided back lawns





Divided back lawns

View of one row of 2 and 3 Bedroom Units south of Hardy Drive. Photo by Kristin Rourke



View of two units (four bedroom on the left and five bedroom on the right) on the north side of Hardy Drive) Photo by Kristin Rourke



The back of a row of two and three bedroom units south of Hardy Drive showing fenced in back yards and parking Photo by Kristin Rourke



View of one and two bedroom units and entrance sign on the south side of Hardy Drive Photo by Kristin Rourke



View of a block of 4 and 5 bedroom units on the northside of Hardy Drive with a garden Photo by Kristin Rourke



View of front yards of units south of Hardy Drive. Photo by Kristin Rourke.



View of one row of 2 and 3 Bedroom Units south of Hardy Drive Photo by Kristin Rourke



View of one row of the Community Center building on the north side of Hardy Drive Photo by Katherine Prater



One Bedroom Apartments on the South East side of Hardy Drive. Photo by Katherine Prater



One Bedroom Apartments on the South East side of Hardy Drive. Photo by Yusen Huang



Living Room in a two bedroom unit. Photo by Katherine Prater



Kitchen in a two-bedroom unit. Photo by Katherine Prater



Staircase to the second floor in a two-bedroom unit. Photo by Katherine Prater



Upstairs hall in a two-bedroom unit. Photo by Katherine Prater



Master bedroom in two-bedroom unit. Photo by Katherine Prater



Second Bedroom in two-bedroom unit. Photo by Katherine Prater



Bathroom in two-bedroom unit. Photo by Katherine Prater

