


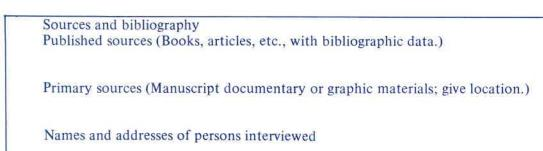
VIRGINIA HISTORIC LANDMARKS COMMISSION

File no. 104 - 72 B Negative no(s). 5073- 2


SURVEY FORM Historic name Common name County/Town/City ALBEMARLE / CHARLOTTESVILLE Street address or route number 500 - 597 E. USGS Quade NARLOTESVILLE EAST VA Date or period Original owner Architect/builder/craftsmen Original use Present owner Source of name Present owner address Source of date **Stories** Present use Foundation and wall const'n Acreage Roof type State condition of structure and environs C State potential threats to structure Note any archaeological interest Should be investigated for possible register potential? yes ____ no ___ Architectural description (Note significant features of plan, structural system and interior and exterior decoration, taking care to point out aspects not visible or clear from photographs. Explain nature and period of all alterations and additions. List any outbuildings and their approximate ages, cemeteries, etc.) VACANT - EVIDENCE OF GAS STATION (POURED CONCRETE BAYS AND CURBS) ON EAST LOT ા ે ચાટે વ 1 <u>1</u> 1 2 4 Interior inspected? Historical significance (Chain of title; individuals, families, events, etc., associated with the property.) 1886 SANBORN MAP INDICATES SITE WAS ONCE LOCATION OF TON STORY, TINSMITH AND OFFICES



Form No. VHLC-01-004



Plan (Indicate locations of rooms, doorways, windows, alterations, etc.)



Name, address and title of recorder KATE KURANDA

WA

