



SURVEY

IDENTIFICATION

roof is tin with raised seams.

ATA

Street Address:	601 East Market Street	Historic Name:	Old Brick Stable
Map and Parcel:	53-100 (was 97)	Date/Period:	Post-Bellum
Census Track & Blo	ock: 1-111	Style:	No Identifiable Style
Address: Present Use:	Michie Company P. O. Box 57, City Offices Unknown	Height to Cornice: Height in Stories: Present Zoning:	
	Livery Stable	Land Area (sq.ft.): Assessed Value (land	21.7 x 183 + imp.): 47,140 + 98,640 = 145,780
	ARCHITECTU	RAL DESCRIPTIO	N
such struct merchants, unknown. B to its conv	ck livery stable is a unique and ures were once frequent in the Co and lawyers that surrounded the uilt of brick, the old stable was ersion to lawyers' offices by Mis to the hill allowing for two stop	ourt Square area serv court house. The exa s used as storage by ss Evalina Magruder i	ving the numberous taverns, act date of this structure is the Michie Company prior .n 1948-1950. The structure


HISTORICAL DESCRIPTION


stable on the uphill side. The stall window openings are still clearly delineated. The

The date that the brick livery stable was built is unknown. The earliest deed reference is in 1896 when W. J. Parrott sold to D. F. Landrum (DB 7-2160. It was sited as commonly known as "The Brick-Stable Lot". The property had many, many owners from 1897 until 1911 when the Michie Company purchased it from Edward M. Antrim (DB 22-224).

GRAPHICS				
201(4.)	201(R)			
2				
CONDITIONS	SOURCES			
Good	City Records Miss Evalina Magruder			

THEOTOT	VIRGINIA
	File no.
HISTO	ORIC LANDMARKS COMMISSION Negative no(s).
MPER TING	SURVEY FORM
Historic name	Common name
County/Town/City	EMARUELCHARUNTERVILLE
Street address or route num USGS Quad	
Original owner	TESVILLE/EAST Date or period
Original use	Architect/builder/craftsmen
Present owner	Source of name
Present owner address	Source of date
Present use	Stories
Acreage	Foundation and wall const'n
	Roof type
State condition of structur	and environs AVERAGE
State potential threats to s	ructure
Note any archaeological in	erest
Should be investigated for	ossible register potential? yes no
Architectural description (lote significant features of plan, structural system and interior and exterior decoration,
taking care to point out as	pects not visible or clear from photographs. Explain nature and period of all alterations
and additions. List any out	uildings and their approximate ages, cemeteries, etc.)
P-01 010	(- ODIALE ANDRICAN) TWO DOL
PRICK	(5 COURSE AMERICAN), THE STORY, ROOF FACES STREET, 3 BAYS.
GABIE	ROOF FALES STDEFT 2 BALK "
10000	inclusion office of phys.
VERVA	MLAK. C. 1810. DOUBLE
DODR	ENTRANCE IN LENTER BAY-
Q DAAR	
O-PAINI	-, RAISED DANEL LOOKS WITH
DUAT	(M DANLIGHT 66 CAGH HUNDALDE!
chept	CEL FRINCIOII. OM SATOI WINDOWS,
FLATA	L, RAISED PANEL DOORS WITH CAL FANLIGHT. 6/4 SASH WINDOWS! RLHES WITH KEYSTONIE
Interior inspected?	
	n of title; individuals, families, events, etc., associated with the property.)
And the second second second second	is or the, mutviduals, fammes, events, etc., associated with the property.)





22-224- 1911 ା~ 3ମ 1889 Michiz Co. from E.M. Antrim - w/ brick stable -Allzquee from Grafton Payne 1901 11-270 Allzquee d Co. occupy it as livery stable where Farish House stable Grafton Payne from Ida Craven 1898 9-212 Craven from D.F. Lavelru Landrum 8-158 1897 Commonly known as "The Brick-stable Lot-" Landrum from chaptery Rock us. Parott 7-216 1896 W. J. Parrott order Book Order Book W.J.TJSON BK.Z. June 19, 1896 -97 20, 22, 25, 35 June 19, 1896 4-348 -after WWII rennovated -

Street Address: 60 E. MARKET p & Farcol: 53-100 (100.97) 3 neus Traet & Block: Present Oumer: Michiz (0. Address: P.O. Box 57 Present Use: OFFICES Original Owner: UNKBOWN Original Use: LIVERY STABLE LIVERY STABLE 5-2287 Historic H mo:"BRICK STABLE LOT" Date/Pariod: Style: Height to Cornice: Height to Cornics: Z t] Present Coning: B-3 Land Arc (s .ft.): 31-7 x183 Assessed Value(1 and+imp)

6 stall windowsall rear bolid brick walls-2 levels - 2 in front 1 rear due to stope hill-

tin roof - built into hill - Miss Evalina 5-2013

Eisrtoric Description.

Mande of Persons Invervioued:

+ 33 CT Old Brick Stable 7-216 W. J. Typon, speccomin in chancery concof Rock on Porroll ite, -> DF Landrum \$300 6/22/1876 "leton N side met at & is of property now used by Burnley Smith & Burnley, & that formerly owned by non matheur, & upon which the Foush Hotel Stable formerly stood & in what is the commonly known as the stable lot " Brick Stable lot " 1-309 (D Fishburne, the under 1877 deed of trud fr NH Manie & wife (A203) > Wm & Parcott N 8/1889 "the Farish House & lat & the upper port of the Jefferson Black which is attached thereto & med of its the Brick stable + lot lying eastwords from the Hotel lat x separated from it by a stratfor alley ----"south at extending to the ground" at caster 6/25/1881 States 500 " stable a lat ACOB Four Houses appear portion of Jefforson Block & the Leitch Home "now recented by the Lessee of the Hotel as Langers' offices" & also the stable adjacent" same as Atom 72-263 1847 for witheren w P Farich, + J Vandoren by deede Wm PFarch > NH Massie 63-489 1867 "Zint in "hutel property known as "Farish House" " Jefferson House, being upper stores of large brick bldg adj Furinh the med in connection of hotel as Barroom & Billiard & along & stable 2 lot across st & just E of Farish House same as for boos Payton 1862 part later the for Early of marine & Vandore


sources of the 3 replections a stable a lot account & put cit reach Henry 1897 1st DF- Landrum Bt LIOG - Noidembt St - 500+0=500 Farrolt 1896,95 Wing Provollest " - Exide vion et - " " to Pay 1894 to some more server bet by the strend the sector of the sector face The first of the second of the Carter Til bay 'n welle wan 9 willen at the a altera - Super shore with a low and of sto the lacend descence a later the segment on the Juglies haven a the walk bet " Take Stool lit ." Stable formally about a walker to a same some by the mathiever a agen which the Fard of Hotel Eardley South + Duraly , that formerely an lation if and which it are desperiently about and line Farmell ette, ~ D.F. Kandenne, "See 9. Type, speccarie in chancery work Roch. 2-216 Plet Frick stable A second second 6.3

and the second Wm PFauch, John Broadan alfred En abinson, John T, 61-229 Randolph, John HB ell, Benj & Flamagla, & John Hart 1863 -7.Wm P Farishy Want Ecolog let 14' on melt, back to alley, being NE corner of square known as the "Montcoello Proporty" also fronte on cross at for Main by Farmer's Bank - Public Eq. Marge brick belog formerly constituting a portion of the "monticello House" 62-494 1563 Geo \$ Payton > Wm P. Frich & Want Early 19332D lots, houses, & power indi-Miker and Home The Jefferson House 3) the Leach House 4)" that part of the stable lot of the Farish House lying W of a line to be beduen even of E side of a em house in rear & E of Farish Home brick stable, so as to sun for Wm mathews live to mat st in a straight line, embracing the Brick stable, which is not a think to be used as a Public Stable, but only a q. private one !! \$ 2,500 47-206 Nelson Barkedale - Geo W. Troysin 1849 121, the Eagle Taven____ 3) lot E of LI, being the same upon which the bruck stable attached to the Eagle Tavorn stands de Mm D. Fitch 7 Backsdale 1842 5) lot adj' stable lot & David Michie's (dec) lot " you which are exceled stalle & shelton for carriage * horses'

\$ 7,250 44-533 John T Barkedale > Neleon Turkadale DEagle Favern (21) 1845 2) parcel E of 21 ageon which brick stable stable stable samere Wm Fitch -7 John T Backedale "Thos Wells est 7 Wm Fitch 1827 \$ 7,250 Wm & Fitch > John T Barkadak 39-234 1) Eagle Tavern (XI) 1842 2) lot E of 21 " upon which the brick stable defendent anne a 31-325 comme > Fitch "3000 1833 "Eagle Tavon of the late, stables immed attached" the Gentler . the profile 2 hours Rege Crisk bloke formely want they a Early - Palla 29. See fronts on own at for spice by lance lef 14 a rebt, back to aller, baig recenter, Radolph John & all Day & Stangton & John that 1562 Kn P Goonely gulling a sunday alfred and have gother T.



1.8



3

